Earthquake response UNDAC deployment to Haiti

28 September 2021

Margherita Fanchiotti & Martijn Viersma



























United Nations Disaster Assessment and Coordination (UNDAC) team







HAITI Earthquake

Casualties and Damage Report from Haiti Civil Protection



as of 18 August 2021

Département, C...

CASUALTIES

DAMAGE

8

52,937

Houses Destroyed

[®]♠

Health Facilities Destroyed

68

Schools Destroyed

Commune

FILTER

Tutte

Tutte

و

12,268

2,187

Injured

Deaths



77,006

Houses Damaged



Health Facilities Damaged

Schools Damaged

Ť

332

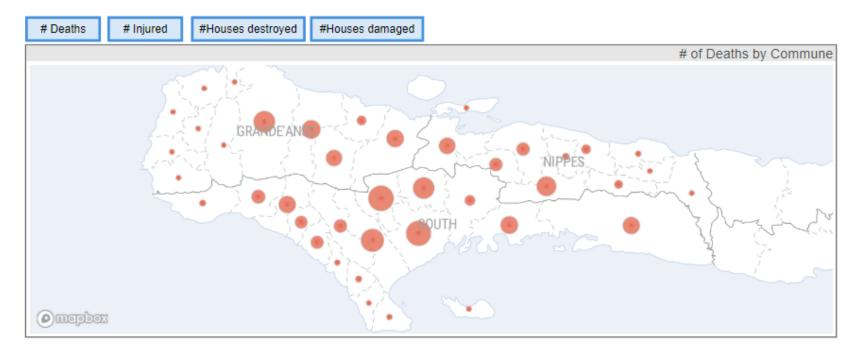
Missing



Affected Families



People in Shelters



UNDAC mission objectives

To support:

- WHO the UN RC/HC, OCHA Country Office and the Government of Haiti
- WHAT with field coordination, assessments and analysis, and information management
- WHERE in the capital (Port-au-Prince) as well as in field locations (Les Cayes, Jeremie and Miragoane)
- WHEN from 16 August to 29 September (two waves)



UNDAC United Nations Disaster Assessment and Coordination (UNDAC) team

Timeline

- 14 August: earthquake
- 15 August: UNDAC M1 / M2
- 16-19 August: UNDAC team arrives in-country, OSOCC set up in PaP
- 20 August: UN DSG visits OSOCC
- 20 August: scoping field missions (Les Cayes, Jeremie, Miragoane), confirmed need for sub-OSOCC and for reinforced field presence in Les Cayes
- 22 August: new M1 to reinforce first wave
- 23-25 August: visit by ASG delegation
- 25-26 August: AST arrival in Les Cayes and sub-OSOCC set up
- 26 August: M1 for second wave
- 20-23 September: UNDAC TL/DTL left country, handover to OCHA and transition phase
- 29 September: last UNDAC member leaving country



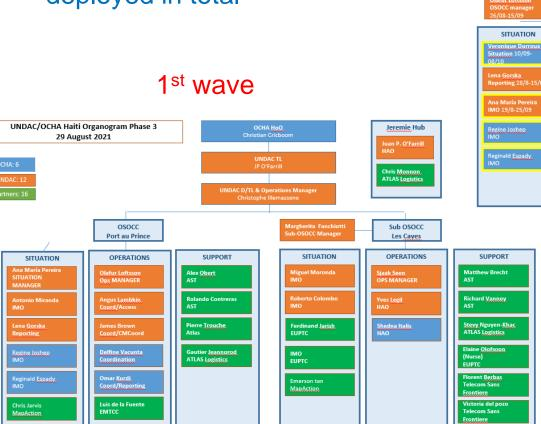


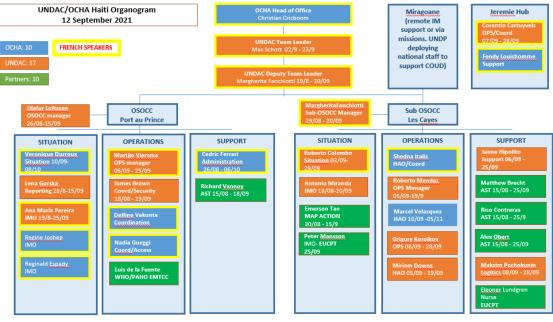
UNDAC United Nations Disaster Assessment and Coordination (UNDAC) team

UNDAC mobilisation

2nd wave

33x UNDAC (incl. ops partners) deployed in total





- ☐ 1st wave: 10 + 4 UNDAC members
- ☐ 2nd wave: 8 UNDAC members
- Ops partners: 11 (MapAction, AST, Atlas Logistique)
- □ Plus EUCP & TSF

UNDAC United Nations Disaster Assessment and Coordination (UNDAC) team

Outcomes/outputs





HAITI

operational presence of humanitarian and development partners in the three earthquake. The Operational Presence

Map gives an indication of the partners

country and invites partners interested to share their info to contact through the

SECTORS PER ORGANISATIONS

that are present at departmental and communal level. This table does not represent all organizations working in the

HAITI EARTHQUAKE, Grand Sud - Operational Presence Map of partners

ORGANISATIONS PER TYPE

DONOR 7

RED CROSS M... 4

CIVIL SOCIETY 3

ORGANISATIONS PER COMMUNE

ORGANISATIONS PER DOMAIN

HUMANITARIAN

RAPPORT D'ÉVALUATION DES BESOINS **TREMBLEMENT DE TERRE 2021**

HAITI

ORGANISATIONS PER SECTOR 152 ORGS. IN 42 COMMUNES

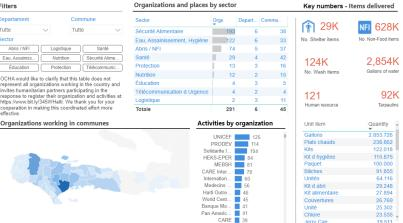
Direction Générale de la Protection Civile (DGPC)

HAITI: EARTHQUAKE 2021

Humanitarian Response

invites humanitarian partners participating in the

Last update: 25/09/2021



Filters

Handover and exit

- 8x OCHA CO personnel involved in the response
- 6x extra OCHA CO personnel requested (from Oct 2021)
- 2x extra OCHA CO international staff requested (Jan-Jun 2022)
- 9x OCHA Surge
- 4x SBPP requested:
 - HAO P4: Fatou Aris, CANADEM (funded by FCDO) – waiting for visa
 - IMO P3: Daniel Blank, ZIF ETA 4 October
 - HAO P3: Thomas Rommel, ZIF ETA 25 October
 - IMO P3: Nadine Rudahindwa, iMMAP waiting for visa





Coordination Saves Lives La coordination sauve des vies La coordinación salva vidas Координация спасает жизни урробото ва робото ва ро